Current or Historic Place	Locala	Domarko					
Adcock	2-NW	Adcock PO opened and closed in 1902 (Smith)					
Alliance	NE 4 NE	PO in operation 1890-1902 (Smith)					
Armstrong	4-NE SE	found on the current USGS 7.5 minute quadrangle map					
Armstrong		named for the Methodist bishop Samuel Armstrong, PO 1891-1988 (Foscue) (Smith)					
Attassi	10-NW	Creek Indian village, also known as Autossee, burned by General Floyd in 1813 (AHC2)					
Autossee	10-NW	also known as Atassi					
Bainbridge	46-SE	PO in operation 1840-1851, gone from maps by 1890 (Smith) found on a map dating from 1944					
Boromville	42-NW SE	b known as Borom, Borom PO open 1894-1917 (Smith)					
Broach Mill	_	appears on the 1979 edition of the county highway map					
Boyds Store		appears on the 1979 edition of the county highway map nd on a map dating from 1937					
•		station found on a map dating from 1915					
Burgin Cabahatchee	52-SW	variant for Tysonville, Cabahatchie PO 1836-1838 (Smith)					
Calebee	6-NW SW						
		PO in operation 1841-1842, 1893-1903, 1905-1907 (Smith)					
Callabee Battleground	21-SW	vali atation found an a man dating from 1015					
Cannons		rail station found on a map dating from 1915					
Carney Station	29-SW	variant for Downs in 1894					
Carrs Store		found on a map dating from 1937					
Chawocelauhatchee		Creek Indian village (AHC2)					
Chehaw	NW	named after the Lower Creek Indian town, PO 1845-1846, 1854-1855,1900-1903 (Harris) (Smith)					
Chesson	SW	PO in operation 1892-1955 (TPT)					
Church Hill PO	18-NW						
Clietts PO	7-NW	Clitts PO 1894-1895, Clietts PO in operation 1895-1903 (smith)					
Cloughs	NW	known as Cloughs Store PO 1872-1891, then Cloughs PO 1892-1894 (Smith)					
Cotton Valley	SE	O in operation 1844-1867, 1878-1894 (Smith)					
Cowles Station	35-NW	ariant for Hornady, PO in operation 1866-1896 (Smith)					
Creek Stand	SE	te of Creek Indian village, PO open 1851-1855, 1879-1920 (Foscue) (Smith)					
Cross Keys	SW	ross Keys PO open 1837-1867, 1890-1903, 1905-1906 (smith)					
Crossroads		und on a map dating from 1904					
Cubahatchee	6-NW	ariant for Tysonville, Cubahatchee PO 1838-1855, 1857-1866, 1892-1921 (Smith)					
Cunningham	29-SW	variant for Downs in 1891					
Davisville	SE	named for a local family; first appears on the 1949 county highway map (Harris)					
Dawkins PO		in operation 1891-1892, 1898-1912 (Smith)					
Dicks Creek		PO open 1853-1867, 1878-1892 (smith)					
Downs	SW	PO open 1902-1946, also known as Kinhaw, Carney and Cunningham (Smith)					
Edwards		rail station found on a map dating from 1904					
Elm PO		in operation 1899-1900 (Smith)					
Fort Davis		named for first postmaster, Fort M. Davis, in 1891 (Foscue)					
Fort Decatur		established 1814 by Colonel H. Y. Milton, PO 1839-1846, 1854-1855, 1857-1859 (Harris2) (Smith)					
Fort Hull		built in 1813-1814 by General John Floyd (Harris2)					
Franklin	NW	incorporated in 1976 (Foscue)					
Franklin Station		found on the current USGS 7.5 minute quadrangle map					
Funks	54-SE	rail station found on a map dating from 1915					
Gabbett PO	17-NW	in operation 1886-1935 (Smith)					
Golddust	NW	PO in operation 1894-1902 (Smith)					
Goodwyns	11-NW	a rail station that first appears on the county highway map of 1937					
Greenwood	22-NW	an agricultural community named for C. W. Green, found on a map dating from 1937					
Hambleton	36-SE	variant for Fort Davis before 1891					
Hannon	SE	PO established in 1892 and closed in 1955 (Smith)					
Hardaway	SW	PO in operation 1853-1867, 1892-present, named for a local family (Harris) (Smith)					
Haydens	12-NW	variant for Milstead in 1890					
Hernando	30-SE	PO in operation 1851-1867 (Smith)					
Hickory Grove	56-NW	community established around a church and school (Heritage44)					
Hornady	NW	also known as Cowles Station, 1886-1896					

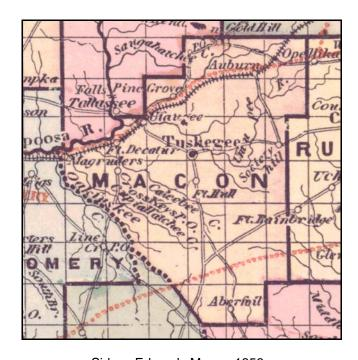
Current or Historic Place	Locale	Remarks				
Iverson PO	1-NW	opened and closed in 1895 (Smith)				
Kelly Store		found on a map dating from 1937				
Kinhaw	29-SW	variant for Downs, Kinhaw PO in operation 1891-1902 (smith)				
LaPlace	SW	PO in operation 1858-1867, 1878-1903, 1905-1906 (Smith)				
Laplako	43-NE	Creek Indian village (AHC2)				
Larsen Store		found on a map dating from 1937				
Liberty City	NW	first appears on the 1953 edition of the county highway map				
Liberty Hill		found on a map dating from 1904				
Little Texas	NE	first appears on the county soil survey map of 1904				
Liverpool	SW	PO in operation 1913-1918 (Smith)				
Lobman	47-SE	rail station appearing on a map dating from 1937				
Lockland	49-SW	PO in operation 1842-1859 (Smith)				
Mabsons	55-SE	rail station found on a map dating from 1915				
McWhorter Store		found on a map dating from 1937				
Milstead	NW	former grist mill site, also known as Haydens, Milstead PO open 1896-1964 (Harris) (Smith)				
Moores Crossroads	3-NE	variant for Notasulga, Moores Crossroads PO open 1843-1849 (Harris) (Smith)				
Mt. Andrew	SW	community around a church found on a map dating from 1953				
Nafolee	15-NW	also spelled Nafalee, variant for Yufali and Upper Ufala (AHC2)				
New Potasi	23-NE	PO in operation 1852-1866 (Smith)				
Notasulga	NE	first Moores Crossroads, Notasulga PO opened in 1849, incorporated in 1893 (Harris) (Smith)				
Pine Grove	51-NE	PO in operation 1840-1846 (Smith)				
Perry Store	14-NW	found on a map dating from 1944				
Persons PO	33-SE	in operation 1857-1870 (Smith)				
Pleasant Hill	NE	first appears on the county soil survey map of 1904				
Pole Cat Springs PO	38-NW	open 1833-1837, the site of several Creek territorial meetings (AHC2) (Smith)				
Prairie	37-SE	found on maps dating from the 1890's				
Purves PO	19-NW	in operation 1905-1914 (Smith)				
Roba	SE	PO established in 1895 and closed in 1979 (Smith)				
Seasha	NE	first appears on the county soil survey map from 1904				
Sharpe Field	63-NW	variant for Tuskegee Army Air Field				
Shorter	NW	also known as Simons Grocery, Shorter PO established in 1893 (Harris) (Smith)				
Shorters Depot	8-NW	PO open 1866-1893, also called Shorters Station (Foscue) (Smith)				
Simons Grocery	39-NW	variant for Shorter				
Sistrunk PO	24-NE	in operation 1878-1879 (Smith)				
Society Hill	NE	PO established in 1837 and closed in 1914 (Smith)				
Sorrel Store	58-NW	found on a map dating from 1937				
Swamp PO	25-SE	in operation 1883-1896 (Smith)				
Talasse	41-NW	Upper Creek village, also spelled Talisi (AHC2)				
Tuskegee	NE	became the county seat in 1833, PO established in 1834, incorporated in 1843 (Foscue)				
Tuskegee Army Air Field	63-NW	home of the "Tuskegee Airmen" from 1941 to 1946				
Tysonville	NW	also known as Cubahatchee, Tysonville PO open 1903-1921 (Smith)				
Uphaupee	64-NW	PO in operation 1837-1866 (Smith)				
Upper Ufala	15-NW	variant for Nafolee and Yufali				
Vaughn Mill	5-NE	19 th century saw mill and cotton gin (AHC2)				
Warriorstand	SE	PO in operation 1846-1866, 1878-1931 (Smith)				
Wheatly	50-SW	rail station appearing on maps dating from 1912 to 1929				
Wilda	48-SW	rail station appearing on maps dating from 1912 to 1929				
Woodland	NW	first appears on the 1953 edition of the county highway map				
Youngblood Store	62-NE	found on a map dating from 1937				
Yufala	44-NE	Creek Indian village, birth place of Osceola (AHC2)				
Yufali	15-NW	variant for Nafolee and Upper Ufala				
Zebede PO		in operation 1900-1902 (Smith)				
I	_	, ,				

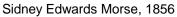
Numerical Listing of Historical Places

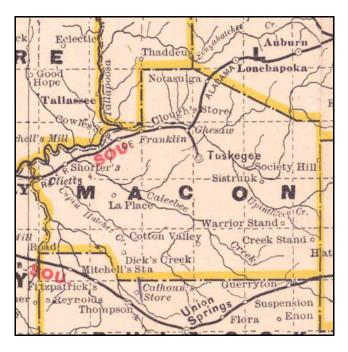
1	Iverson PO	13	Fort Decatur	25	Swamp PO	37	Prairie	51	Pine Grove
2	Adcock	14	Perry Store	26	Zebede PO	38	Pole Cat Springs PO	52	Burgin
3	Moores Crossroads	15	Nafolee	27	Dicks Creek	39	Simons Grocery	53	Cannons
4	Armstrong	15	Yufali	28	Edwards	40	Liberty Hill	54	Funks
5	Vaughn Mill	15	Upper Ufala	29	Kinhaw	41	Talasse	55	Mabsons
6	Cabahatchee	16	Franklin Station	29	Carney Station	42	Baldwin Farms	56	Hickory Grove
6	Cubahatchee	17	Gabbett PO	29	Cunningham	43	Laplako	57	McWhorter Store
7	Clietts PO	18	Church Hill PO	30	Hernando	44	Yufala	58	Sorrel Store
8	Shorters Depot	19	Purves PO	31	Dawkins PO	45	Chawocelauhatchee	59	Boyds Store
9	Larsen Store	20	Elm PO	32	Crossroads	46	Bainbridge	60	Carrs Store
10	Atassi	21	Callabee Battleground	33	Persons PO	47	Lobman	61	Kelly Store
10	Autossee	22	Greenwood	34	Fort Hull	48	Wilda	62	Youngblood Store
11	Goodwyns	23	New Potasi	35	Cowles Station	49	Lockland	63	Tuskegee Army Air Field
12	Haydens	24	Sistrunk PO	36	Hambleton	50	Wheatly	63	Sharpe Field
								64	Uphaupee

U.S. Census of Population by Decade

			•										
Towns	2000	1990	1980	1970	1960	1950	1940	1930	1920	1910	1900	1890	1880
Franklin	149	152	133										
Hardaway									310	300	200		
Notasulga	916	979	876	833	884	816	863	756	619	512		332	336
Shorter	355	461	461										
Society Hill													113
Tuskegee	11,846	12,257	13,327	11,028	7,420	6,712	3,937	3,314	2,475	2,803	2,170	1,803	2,370
Warrior Stand												215	145







Hudgins & Company, 1882