Current or <b>Historic</b> Place	Locale	Remarks			
Aetna PO		established in 1887 and discontinued in 1900 (Smith)			
Afro PO		in operation 1894-1901, locally known as Cotton Box (Smith) (Heritage31)			
Amacus PO		established in 1890 and discontinued in 1895 (Smith)			
Anderson Mill		· ,			
Asa PO		found on the county soil survey map dating from 1920 in operation 1895-1905 (TPT)			
Atoka PO		in operation 1895-1905 (TPT)			
Aus-Kel Springs		a health resort in 1908 (AHC2)			
Bailey Crossroads	NE NE	first appears on the 1937 edition of the county highway map			
Bald Hill	NE NE	community around a church, spelled Ball Hill on county highway maps of 1954 and earlier			
Ball Hill		variant for Bald Hill found on county highway maps dating from 1938 to 1954			
Barkers Ferry					
Baxley PO		found on a map dating from 1856 in operation 1901-1904 (Smith)			
Bellwood	NE	station on Central of Georgia Railroad, PO established in 1900, incorporated in 1907 (Owen)			
Black	SE	founded by the Black family, PO established in 1902, incorporated in 1905 (Owen)			
Burkett		variant for Ganer as found on maps dating from 1906 to 1915			
Burkett	62-NE	community surrounding a rural school (Heritage 31)			
Campbell Ferry		operated at the original site of Geneva from 1864 to 1884 by Jane Campbell (AHC2)			
Campbell Ferry Carter Mill		found on the county soil survey map dating from 1920			
Center Ridge	NW	community around a church and school found on a map dating from 1920			
Chancellor	NW	named for settler Wiley J. Chancellor, PO established in 1900 (Harris)			
Clemmons City	44-NE	variant for Hartford, founded in 1894, the name changed in 1895 (Harris)			
Coffee Springs	NW	PO established in 1876, incorporated in 1900, a resort named for the creek (Foscue)			
Cooks Ferry Bridge		found on the county soil survey map dating from 1920			
Cooks Ferry Bridge Costilla		PO established in 1894, discontinued in 1904, variant for Fairfield (Smith)			
Costilia Cotton Box		also known as Afro PO (Heritage31)			
Crutchfield PO		in operation 1881-1883 (Smith)			
Dean Mill		• • • • • • • • • • • • • • • • • • • •			
Dean Mili Devonia PO		found on a map dating from 1920 in operation 1891-1895 (Smith)			
Dundee		Dundee PO established in 1880 and closed in 1904 (Smith)			
Eagan		PO open 1901-1902 (Foscue) (Smith)			
Earlytown		first appears on the 1981 edition of the county highway map			
Elton		of appears on the 1981 edition of the county nighway map  D in operation 1879-1901 (smith)			
Epperson		rail station appearing on maps dating from 1929 to 1950			
Epsy PO		established in 1902, discontinued in 1905 (Smith)			
Eunola	SE	incorporated in 1885, PO open 1886-1887 and 1889-1906 (Foscue) (Smith)			
Fadette	SE	settled in 1880's, PO in operation 1891-1906 (Harris)			
Fairfield		variant for Costilla			
Flat PO	_	in operation 1898-1903 (Smith)			
Fleaming PO	1-NW	in operation 1890-1896 (Smith)			
Ganer	SW	also known as Burkett; named for local family, PO in operation 1902-1919 (Foscue) (Smtih)			
Geneva	SW	became the county seat in 1868, incorporated in 1875, PO established in 1840 (Foscue) (Smith)			
Goat Hill		also known as Liberty Chapel (Harris)			
Golson		rail station found on a map dating from 1915			
Hacoda	SW	first called Martha, renamed in 1904, Inc. 1907, PO 1904-1956 (Harris2) (TPT)			
Halls Mill		found on the county soil survey map dating from 1920			
Hartford	NE	originally Clemmons City, renamed when PO est. in 1895, Inc. in 1897 (Foscue)			
Hays Ferry		appears as Hays Ferry Bridge on a 1920 map			
Hendrix Crossroads	NE	first appears on county highway map dating from 1969			
High Bluff		PO in operation 1856-1866, 1869-1871, 1890-1906 (Smith)			
Highfalls		PO in operation 1856-1899 (Smith)			
Highnote PO	39-SE	established in 1896, discontinued in 1909 (Smith)			
Hinson Mill		found on a map dating from 1920			
Hinsons Store		found on the county soil survey map dating from 1920			
Junction PO		in operation 1898-1899 (Smith)			
Kelly Mill		found on the county soil survey map dating from 1920			
Kellys Crossroads		first appears on county highway map dating from 1938			
itonya Orosaroada	OL.	mos appears on county ingriway map dating from 1800			

Current or <b>Historic</b> Place	Locale	Remarks					
Lee Chapel	SE	also known as Warwick					
Liberty Chapel	54-SW	also known as Goat Hill (Harris)					
Light PO	16-NE	in operation 1900-1903, the community has been annexed into Malvern (Smith)					
Lowery	NW	named for Bill Lowery, PO established in 1903 and closed in 1916 (Smith) (Heritage 31)					
Lupton PO	13-NE	in operation 1895-1900 (Smith)					
Lytle	SW	PO established in 1899, discontinued in 1905 (Smith)					
Mab	59-NE	rail station found on a map dating from 1929					
Malvern	NE	first known as Eagan with PO in 1901, Malvern PO established 1902, incorporated in 1904 (Foscue)					
Marl	NW	also known as Pea, Marl PO in operation 1888-1907 (Smith)					
Marshall Mill	6-NW	stablished in the 1870's by Joseph Marshall, closed in the 1970's (Heritage 31)					
Martha	18-SW	first name of Hacoda, Martha PO open 1882-1904, incorporated in 1907 (Harris) (Smith)					
Martin Store	9-NE	found on the county soil survey map dating from 1920					
Millville	37-SE	PO in operation 1876-1877 (Smith)					
Morris Mill	29-SW	found on the county soil survey map dating from 1920					
Morrisville	28-SW	appears on the 1938 county highway map					
Noblin	53-SE	PO in operation 1884-1891 (Smith)					
Oak Grove	NE	community around a church and school found on a map dating from 1920					
Pea	24-NW	variant for Marl, Pea PO open 1884-1888 (Smith)					
Pera	3-NW	a railroad town founded in 1900, PO in operation 1901-1909 (Harris) (Smith)					
Piney Grove	NW	community around a church and school found on a map dating from 1920					
Pledger PO	26-NW	in operation 1900-1904 (Smith)					
Pond Town	43-SE	Pond Town PO in operation 1858-1866 (Smith)					
Russ PO	41-SE	in operation 1892-1900 (Smith)					
Samson	NW	PO established in 1903, incorporated in 1905, rail junction (Foscue)					
Scranton	NE	rail station that began to appear on maps dating from the late 1920's					
Sellers Store	4-NW	found on a map dating from 1920					
Sellersville	NW	founded by W. B. Sellers, PO open 1901 to 1912 (Smith) (Heritage 31)					
Slocomb	NE	named for the first postmaster F. W. Slocomb, appointed in 1900, incorporated in 1901 (Foscue)					
Somerset	SW						
Spears	NW	PO in operation 1904-1929 (Smith)					
Spring Creek	31-SE	found on the county soil survey map dating from 1920					
Stevens Ferry	52-SW	appears as Stevens Ferry Bridge on a 1920 map					
Thurston	SE	first appears on a map dating from 1920					
Tillman PO	30-SW	established in 1903, discontinued in 1905 (Smith)					
Toro	65-NE	rail station found on a map dating from 1915					
Turners Ferry	10-NE	found on the county soil survey map dating from 1920					
Underwood Mill	5-NW	found on the county soil survey map dating from 1920					
Underwood Mill	50-NE	found on the county soil survey map dating from 1920					
Union	63-NE	community around a church and school (Heritage 31)					
Vanlandingham Mill	36-SE	still appears on the current USGS 7.5 minute quadrangle map					
Vaughanville	SW	named for Dan and Aich Vaughnan, PO in operation 1879-1914 (Smith) (Heritage 31)					
Walker Chapel	55-SE	appears on a map dating from 1920					
Warwick	40-SE	PO in operation 1880-1897 and 1900-1902 (Smith)					
Watford PO	44 NE	in operation 1886-1903 (Smith)					
	14-NE						
Weeks	NW	community around a church and school found on a map dating from 1920					
Weeks Whitaker							
	NW	community around a church and school found on a map dating from 1920					

## **Numerical Listing of Historical Places**

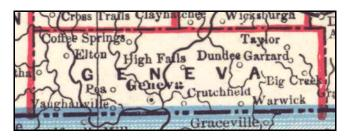
1	Fleaming PO	14	Watford PO	27	Fairfield	41	Russ PO	54	Goat Hill
2	Junction PO	15	Halls Mill	28	Morrisville	42	Anderson Mill	54	Liberty Chapel
3	Elton	16	Light PO	29	Morris Mill	43	Pond Town	55	Walker Chapel
3	Pera	17	Eagan	30	Tillman PO	44	Clemmons City	56	Aus-Kel Springs
4	Sellers Store	18	Martha	31	Spring Creek	45	Afro PO	57	Campbell Ferry
5	Underwood Mill	19	Asa PO	32	Carter Mill	45	Cotton Box	58	Burkett
6	Marshall Mill	20	Hays Ferry	33	Kelly Mill	46	Epsy PO	59	Mab
7	Epperson	21	Barkers Ferry	34	Atoka PO	47	Zell PO	60	Dundee
8	Aetna PO	22	Cooks Ferry Bridge	35	Crutchfield PO	48	Whitaker	61	Ball Hill
9	Martin Store	23	Flat PO	36	Vanlandingham Mill	49	Hinsons Store	62	Burns
10	Turners Ferry	24	Pea	37	Millville	50	Underwood Mill	63	Union
11	Hinson Mill	25	Amacus PO	38	Devonia PO	51	Baxley PO	64	Golson
12	Dean Mill	26	Pledger PO	39	Highnote PO	52	Stevens Ferry	65	Toro
13	Lupton PO	27	Costilla	40	Warwick	53	Noblin		

## U.S. Census of Population by Decade


Towns	2000	1990	1980	1970	1960	1950	1940	1930	1920	1910	1900	1890
Bellwood					273	263	285	299		201		
Black	202	174	156	171	133	239	348	335	614	485		
Coffee Springs	251	295	339	329	205	173	196	258	312	503		
Dundee											249	
Eunola	182	199	169	141	124	112	113				132	
Geneva	4,388	4,681	4,866	4,398	3,840	3,579	2,803	1,593	1,581	969	1,032	637
Hartford	2,369	2,448	2,647	2,648	1,956	1,655	1,494	1,419	1,561	1,159	382	
Malvern	1,215	570	558	227	213	196	190	207	221	173		
Samson	2,071	2,190	2,402	2,257	1,932	2,204	2,182	1,656	1,646	1,350		
Slocomb	2,052	1,906	2,153	1,883	1,368	1,219	1,041	964	581	896		



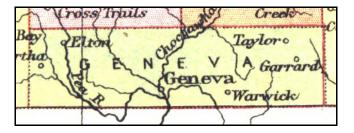
Hudgins & Company, 1882



People's Publishing, 1889



G.F. Cram, 1885



J. Bartholomew, 1890