Current or <b>Historia</b> Place	Locala	Domarka
Current or Historic Place		
Air Mount PO		in operation 1838-1866, 1886-1889 (smith)
Alameda	23-NE	established 1888, Talcott PO 1892-1897, Alameda PO open 1897-1922 (Smith) (Heritage13)
Alexander Landing		found on a map dating from 1887
Allen	SE	named for the early settler Allen Coleman, PO open 1900-1986 (Harris) (Smith)
Alma	SE	named for the school teacher Alma Flinn, PO open 1890-1985 (Foscue) (Smith)
Amity		community associated with an area Baptist Church established around 1870
Asbury		Asbury Church and cemetery are all that remain here
Atkeison	NE	PO in operation 1889-1923, also appears on maps spelled Atkinson (Smith)
Atkeison Station		spelled Atkinson Station on the 1912 edition of the soil survey map
Baggett		also known as Baggetts Store, PO in operation 1883-1890 (Smith)
Baileys Landing		found on the 1972 edition of the USGS 7.5 minute quadrangle
Barlow Bend		named for the plantation owner Thaddeus Barlow, PO 1877-1976 (Foscue) (Smith)
Bashi	NW	named for Bashi Creek, PO in operation 1849-1866, 1875-1962 (Harris) (Smith)
Batchelors Landing	84-SW	found on a United States Army Corps of Engineers map of 1978
Beckhams Landing	48-SW	found on a United States Army Corps of Engineers map of 1941
Bedsole	100-NW	PO in operation 1883-1891 (Smith)
Bedsoles Store	167-NW	found on a map dating from 1879
Behrman	24-NE	variant for Fulton, PO in operation 1889-1896 (Harris) (Smith)
Berris Landing	85-SW	found on a United States Army Corps of Engineers map of 1941
Bethel	132-NW	community associated with Baptist Church and Cemetery
Betts Lower Landing	92-SW	found on current the U.S.G.S. 7.5 minute quadrangle
Bolentown	49-SW	named for the Bolen Lumber Company, circa 1890 (Heritage13)
Brewers Store	61-SE	found on a map dating from 1912
Buena Vista Landing		found on a map dating from 1912
Cades Landing		found on a map dating from 1837
Campbell	NW	first known as Millersville, PO established in 1886, named after a local doctor (Harris)
Campbell Landing		found on a map dating from 1912
Campbells Mill		found on a map dating from 1856
Cane Creek		variant for Chance 1880-1892 (Foscue)
Carlstons Saw Mill		found on a map dating from 1856
Carlton		the original PO was called Hal's Lake, Carlton PO open 1902-1966 (Foscue) (Smith)
Carney Bluff		PO in operation 1878-1882, 1886-1887 (Smith)
Carney Landing		found on a map dating from 1837, also known as Fort Curney
Carters Landing		found on a map dating from 1912
Castle Plantation		also known as Gilmore, Cedar Creek and Forbes Plantation
Cedar Creek Landing		found on a map dating from 1912
Cedar Creek Plantation		also known as Gilmore, Castle and Forbes Plantation
Cedar Forks		community around a church found on maps dating from 1937-1998
Center Point	NW	community around a church found on maps dating from 1971
Central Salt Works		also known as Salt Mountain
Chance	NE	called Cane Creek from 1880-1892, PO in operation 1892-1986 (Foscue) (Smith)
	98-SE	
Cherry Chilton	98-SE NW	PO in operation 1880-1887 (Smith) also known as Mitcham, PO in operation 1898-1917 (Smith)
Choctaw Pluff	9-NE	variant for Thomasville founded in 1789, PO in operation 1868-1871, 1878-1883, 1897-1958 (Foscue) (Smith)
Choctaw Bluff		, , , , , , , , , , , , , , , , , , , ,
Choctaw Corner	7-NE	PO open 1849-1907, declined after being bypassed by the railroad (Smith) (Graham)
Christmas Landing		found on a map dating from 1912
Clantons Landing		found on the United States Army Corps of Engineers map of 1903
Clarkes Store		found on a map dating from 1879
Clarksville	NW	county seat 1820-1831, PO in operation 1821-1854, 1894-1915 (Harris2) (Smith)
Cobbville	45-NE	PO in operation 1893-1911, name changed to Lyford PO in 1911 (smith)
Coffeeville	NW	settled 1808, PO established in 1817, named for General John Coffee (Foscue) (Smith)
Conde		PO in operation 1886-1907 (Smith)
Cowans Gin		found on the United States Army Corps of Engineers map of 1978
Coxes Woodyard Landing	20-NW	currently known as Nichols Landing

O Illatada Blace	1 1 -	Describe
Current or <b>Historic</b> Place	Locale	Remarks
Dallas Landing	126-SW	
Damon	26-NE	PO in operation 1899-1920 (Smith)
Davis Bluff PO	155-NW	in operation 1890-1895 (Smith)
Dead Level PO	94-NW	in operation 1856-1866, 1873-1894 (Smith)
Dewitts Landing	50-SE	found on a United States Army Corps of Engineers map dating from 1941
Dickenson Station	136-NE	variant for Dickinson
Dickinson	NE	Dickinson PO open 1888-1987, also known as Marianna and Gayle (Foscue) (Smith) (Heritage13)
Dubose Landing	51-SW	found on a United States Army Corps of Engineers map dating from 1941
East Bassetts Landing	66-SW	found on a United States Army Corps of Engineers map dating from 1941
East Maher Landing	91-SW	found on a United States Army Corps of Engineers map dating from 1941
Emmons Gin	117-SE	found on a map dating from 1879
Eustis PO	120-NE	served the Pleasant Grove community, in operation 1889-1908 (Clarke CHS) (Smith)
Failetown	NW	PO in operation 1918-1936 (Smith)
Fakit Chipunta	16-NW	also known as Turkey Town, one of the last Choctaw towns east of the Tombigee (AHC2)
Finley Crossing	NE	appears as Finley Crossroads on a 1937 map and Finley Crossing on a 1991 map
Flynn Gin Landing	135-SE	found on the 1972 edition of the USGS 7.5 minute quadrangle
Forbes Plantation		also known as Gilmore, Castle and Cedar Creek Plantation
Forestdale		PO in operation 1905-1934 (Smith)
Fort Curney		also known as Corney and Carney Landing, at the home of Joshiah Corney (AHC2)
Fort Easley		built in 1813 to provide defense against the Indians (Harris2)
Fort Glass		built during the Creek War of 1813 to 1814
Fort Guilett		built in 1862 to guard a nearby saltworks (Harris2)
Fort Lavier		built in 1813 to provide defense against the Indians (Harris2)
Fort Madison		built by settlers in 1813 and commanded by Sam Dale (AHC2) (Harris2)
Fort Singuefield		built to protect the settlers from the Indians, circa 1813 (Graham)
Fort Stonewall		Confederate earthworks on Choctaw Bluff destroyed in 1865 (AHC2)
Fort White	40-NE	variant for Grove Hill circa 1813-1814, a log stockade (AHC2) (Foscue)
Frenchs Landing		found on a map dating from 1837, later known as Smith Landing
Fulton	NE	first called Wades Station, then Behrman, Fulton PO established in 1896 (Foscue)
Gainestown	SE	PO established in 1848, named for Indian agents George Gaines & General E.P. Gaines (Foscue)
Gainestown Ferry Gasport PO	63-SE	found on a map dating from 1912 variant for Gosport
Gayle		variant for Dickinson
Gilmore Plantation		also known as Castle, Cedar Creek and Forbes Plantation
Glass Redoubt		, , , , , , , , , , , , , , , , , , ,
		built by Zachariah Glass in 1813 (Harris2), also known as Fort Glass
Glendon	55-SE NW	PO in operation 1894-1902, 1912-1922 (Smith)
Glover		named for local family in the early 1800's, PO open 1885-1946 (Clarke CHS) (Smith)
Good Hope	138-NE	variant for Peacock
Good Springs	38-SW	variant for Winn
Gosport	SE 434 SE	PO open 1834-1857, 1869-1969, founded by Colonel Samuel Forwood (Harris) (Smith)
Gosport Landing		appears on maps until 1887
Greenwood	NE	first appears on the 1971 edition of the county highway map
Grove Hill	NE	PO established in 1828, became the county seat in 1831, incorporated in 1929 (Foscue)
H.G. Davis Landing	127-SE	
Hals Lake	115-SW	variant for Carlton, Hals Lake PO in operation 1892-1900 (Smith))
Harry Davis Landing		found on a United States Army Corps of Engineers map dating from 1943
Harwells Landing		found on a United States Army Corps of Engineers map dating from 1903
Herons Landing	83-SE	found on a map dating from 1912
Hickory Hall	60-SE	found on maps dating from the early 1890's
High Bluff	79-SE	found on a map dating from 1856
Holtamville	NW	PO in operation 1925-1954 (Clarke CHS)
Horeb	42-SE	variant for Whatley, Horeb PO in operation 1887-1890 (Smith)
Horrace Williams Landing		found on a United States Army Corps of Engineers map dating from 1903
J.B. Malones Landing		found on a United States Army Corps of Engineers map dating from 1903
J.W. Thornton Landing	12-NW	found on a United States Army Corps of Engineers map dating from 1903

O Ulataria Blaca	Lasala	Describe
Current or <b>Historic</b> Place	Locale	Remarks
Jackson	SW	Republicville in 1813, then Pine Level in 1816, PO established 1818, incorporated in 1887 (Foscue)
Jackson Landing		also known as Princes Landing in 1886
Jackson Springs		found on a map dating from 1912
Jackson Station		found on a map dating from 1905
James Landing	170-SE	found on a map dating from 1837
James Landing	82-SE	found on a map dating from 1868
Joe Davis Landing	128-SW	
Johnsons Landing	87-SW	
Keiths Gin Landing	73-SW	
Kirven	57-SE	PO in operation 1925-1929 (Smith)
Landrums Fort	37-NW	built by settlers in 1813 (Harris2)
Lees Store	65-SE	found on a map dating from 1912
Log Landing	3-NW	found on a United States Army Corps of Engineers map dating from 1978
Lombard Landing	77-SE	found on a United States Army Corps of Engineers map dating from 1943
Lowder Springs	6-NW	variant for Tallahatta Springs, named for George Lowder (Clarke CHS)
Lower Madison Landing	129-SE	
Lower Salt Works	107-SW	
Lyford		formerly Cobbville PO, Lyford PO in operation 1911-1914 (Smith)
Macon	40-NE	variant for Grove Hill, name changed from Macon to Grove Hill in 1832 (Harris)
Madison Landing		found on the 1975 edition of the USGS 7.5 minute quadrangle
Magoffins Store	40-NE	
Manila	SE	PO established in 1898 and discontinued in 1968 (Smith)
Marianna		variant for Dickinson
Marshall Ferry Landing		found on a United States Army Corps of Engineers map dating from 1943
Masons Landing		found on a map dating from 1916
Masons Lower Landing	74-SW	Tourist of a map sating from 1310
Mathews		former site of Mathews Chapel and Mathews School
Mathewson Landing		found on map dating from 1837, currently known as Upper Madison Landing
Mathewson Sawmill		1 1
	SW	found on a map dating from1837
Mays Crossroads		found as simply Crossroads on a map dating from 1908
Mays Woodyard Landing		found on a United States Army Corps of Engineers map dating from 1903
McDuffys Gin		variant for Chance
McEntyre	NW	also called New Prospect, McEntyre PO in operation 1890-1908 (USPO) (Smith)
McGrews Fort		built by William and John McGrew in 1813 (Harris2)
McIver PO		in operation 1898-1903, 1906-1910 (Smith)
McVay	SW	PO in operation 1910-1930 (Smith)
Mechanics Grove		PO in operation 1829-1842 (Smith)
Midway	SE	community around a church found on a map dating from 1912
Milers Gin Landing		found on a United States Army Corps of Engineers map dating from 1903
Millersville	5-NW	variant for Campbell
Mitcham	21-NW	
Mitchells Woodyard Landing		appears on a map dated 1837
Moores Landing		found on a 1943 Corps of Engineers map, appears as Tate Landing on a map from 1856
Morvin	NW	PO open 1851-1866, 1875-1989, the name means 'old red hill' (Harris) (Smith)
Motts PO	160-NE	in operation 1830-1849 (Smith)
Moures Landing	67-SW	found on a United States Army Corps of Engineers map dating from 1903
Murphy PO	137-SE	in operation 1890-1895 (Smith)
Murrells Landing	19-NW	variant for Coffeeville, circa 1808 (Clarke CHS)
Nealton	101-SW	PO in operation 1888-1909 (Smith)
Nettleboro	NE	PO established 1876 and closed in 1954 (Smith)
New Prospect	119-NW	
Nichola		PO in operation 1890-1910 (Smith)
Nichols Landing		formerly Coxes Woodyard Landing
Nobles Gin Landing	2-NW	found on a United States Army Corps of Engineers map dating from 1903
Nunnelee		PO in operation 1882-1884 (Smith)
	81-SE	. , ,
Olive Ferry	81-SE	

	1	
Current or <b>Historic</b> Place	Locale	Remarks
Opine	NW	PO in operation 1898-1902, 1904-1926, 1928-1945 (Smith)
Osage Woodyard Landing	133-NW	found on the 1975 edition of the USGS 7.5 minute quadrangle
Oven Bluff	163-SW	now a fish camp that can be found on current maps
Paynes	72-SW	found on a map dating from 1912
Peacock	NE	PO in operation 1900-1948 (Clarke CHS)
Perry Chapel	SE	appears on a map dating from 1912
Phil Mays Landing	69-SW	found on a U.S. Army Corps of Engineers map dating from 1903
Pickens Landing		PO in operation 1878-1890 (Smith)
Pine Level	54-SW	
Pine Tree Landing	30-NW	also known as Singletons Landing
Pleasant Grove		also called Tatillaba (Clarke CHS)
Pleasant Hill		the area PO was called Eustis (Clarke CHS)
Pouncey		found on maps dating from 1891 to 1950
Presnall Landing		found on a United States Army Corps of Engineers map dating from 1943
Princes Landing		also known as Jackson Landing
Pugh		PO in operation 1909-1912 (Smith)
Republicville		variant for Jackson circa 1813 (Foscue)
Rice PO		in operation 1899-1900 (Smith)
River Hill		variant for Salitpa before 1855 (Foscue)
Roang Landing	130-SE	Variant for Gampa Sciore 1000 (roscue)
Rock Bar	4-NW	variant for Cunningham before 1885 (Clarke CHS)
Rock Springs		variant for Cades Landing, found on the 1972 edition of the USGS 7.5 minute quadrangle
Rockcastle		found on a map dating from 1894
Rockville	SW	
		named for Rockville Academy circa 1830-1938, PO in operation 1900-1940 (Foscue)
Rosenburg PO Roundhill		in operation 1898-1899 (Smith)
	NE	appears on a map dating from 1937
Rural	NE	PO established 1874, discontinued 1891, then reopened from 1903-1941 (Smith)
Salitpa	SW	first known as River Hill, PO established in 1880 (Foscue)
Salt Mountain		also known as Central Salt Works
Sand Flat	22-NE	variant for Springfield
Scruggs Landing		found on the 1971 edition of the USGS 7.5 minute quadrangle
Scyrene	NE	PO established in 1901 and discontinued 1954 (Smith)
Sellers Landing		found on the 1971 edition of the USGS 7.5 minute quadrangle
Shady Grove		community around a church dating to the 1850's
Shields Ferry		found on a map dating from 1837
Shultys Landing		found on the 1972 edition of the USGS 7.5 minute quadrangle
Singleton PO		in operation 1880-1904 (Smith)
Singletons Landing	30-NW	found on a map dating from 1912
Smith Landing	78-SE	appears as Frenchs Landing on a map dating from 1837
Smithville	40-NE	variant for Grove Hill in the 1820's (Harris)
Smyer	NW	PO established 1919 and discontinued 1942 (Smith)
Springfield	NE	appears on a map dating from 1937
St. David PO	158-NW	in operation 1901-1903 (Smith)
St. Paul	145-SW	community around a church and school
St. Paul PO	25-NE	variant for Scyrene, in operation 1849-1866 (Smith)
Starks Landing	34-SW	found on a map dating from 1837, also known as Watts Landing
Stave Creek	140-SW	community around Baptist Church founded in 1859
Suggsville	SE	PO operational 1818-1959, 1814 William Suggs opened a store here (Foscue) (Smith)
Suggsville Station		variant for Allen, found on a map dating from 1905
Talcott PO	23-NE	Talcott PO open 1892-1897, then Alameda PO 1897-1922 (Smith) (Heritage13)
Tallahatta Springs	NW	first called Lowder Springs, renamed in 1840's, PO open 1876-1948 (Harris) (Smith)
Tate Landing	90-SE	found on a map dating from 1856, later known as Moores Landing
Tatillaba	36-NW	PO in operation 1888-1914, also known as Pleasant Grove (Clarke CHS)
Tattlersville	NW	first appears on the 1971 edition of the county highway map
Thomasville	NE	PO est. in 1888, incorporated in 1899, named for the railroad financier, Samuel Thomas (Foscue)
Thomasville Air Force Station		in operation from 1940 to 1944
	1.1.1-14E	וווי פאסו מווסוו ווסוו ווסוד נס ווסדי

Current or <b>Historic</b> Place	Locale	Remarks
Thompson Landing	18-NW	found on a map dating from 1837
Thortons Landing	15-NW	found on a map dating from 1912
Thortons Lower Landing	17-NW	
Toddtown	SW	first appears on the 1971 edition of the county highway map
Turkey Town	16-NW	also known by the Indian name Fakit Chipunta, PO discontinued in 1905
Turners Landing	13-NW	found on a map dating from 1912
Union	41-SE	the Baptist church at the site was established in 1902 (Clarke CHS)
Union Chapel	121-NW	variant for Tattersville (Clarke CHS)
Upper Madison Landing	89-SE	formerly known as Mathewson Landing
Upper Salt Works	105-SW	
Vashti	NE	PO in operation 1877-1881, 1884-1907 (Smith)
Vickers	165-NE	a rail station found on a map dating from 1915
Wades Station	24-NE	variant for Fulton
Waites Landing	33-NW	found on a United States Army Corps of Engineers map dating from 1903
Walker Springs	SE	named for tavern owner William Walker in 1811, PO established 1879 (Foscue) (Smith)
Watts Landing	34-SW	variant for Starks Landing, found on a United States Army Corps of Engineers map of 1903
Weeks Pond	164-NE	a rail station found on a map dating from 1915
West Bend	NW	PO in operation 1888-1914 and 1924-1926 (Smith)
Whatley	SE	named for Franklin Whatley, PO established in 1890, formerly Horeb (Foscue)
White Fort	168-NE	found on a map dating from 1837
Wilderness	159-NW	PO in operation 1841-1854 (Smith)
Williamson Store	47-SE	found on a map dating from 1912
Wilsons Mill	53-SW	found on a map dating from 1856
Wings Lower Landing	67-SW	found on a United States Army Corps of Engineers map dating from 1903
Wings Upper Landing	52-SW	found on a United States Army Corps of Engineers map dating from 1903
Winn	SW	named after 1 <sup>st</sup> postmaster Frank Winn, who was appointed in 1881, PO closed 1953 (Foscue) (Smith)
Woods Bluff	NW	PO in operation 1835-1837, 1875-1890, 1895-1937 (Smith)
Zimco	NW	named for the Zimmerman Manufacturing Company in operation here in the 1890's (Foscue)

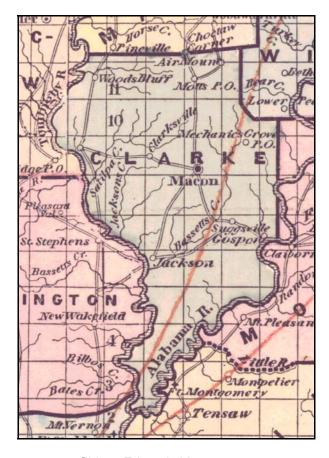
## **Numerical Listing of Historical Places**

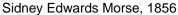
1	Pickens Landing	25	St. Paul PO	46	Presnall Landing	72	Paynes	96	Choctaw Bluff
2	Nobles Gin Landing	26	Damon	47	Williamson Store	73	Keiths Gin Landing	97	Singleton PO
3	Log Landing	27	Madison Landing	48	Beckhams Landing	74	Masons Lower Landing	98	Cherry
4	Rock Bar	28	Clantons Landing	49	Bolentown	75	Carters Landing	99	Baggett
5	Millersville	29	Horrace Williams Landing	50	Dewitts Landing	76	Gainestown Ferry	100	Bedsole
6	Lowder Springs	30	Pine Tree Landing	51	Dubose Landing	77	Lombard Landing	101	Nealton
7	Choctaw Corner	30	Singletons Landing	52	Wings Upper Landing	78	Frenchs Landing	102	Suggsville Station
8	Carlstons Saw Mill	31	J.B. Malones Landing	53	Wilsons Mill	78	Smith Landing	103	Conde
9	Choctaw	32	Buena Vista Landing	54	Pine Level	79	High Bluff	103	Fort Stonewall
10	Atkinson Station	33	Waites Landing	54	Republicville	80	Marshall Ferry Landing	104	Rockcastle
11	Air Mount PO	34	Watts Landing	55	Glendon	81	Olive Ferry	105	Upper Salt Works
12	J.W. Thornton Landing	34	Starks Landing	56	Nichola	82	James Landing	106	Central Salt Works
13	Turners Landing	35	River Hill	57	Kirven	83	Herons Landing	106	Salt Mountain
14	Mays Woodyard Landing	36	Pleasant Grove	58	Cedar Forks	84	Batchelors Landing	107	Lower Salt Works
15	Thortons Landing	36	Tatillaba	59	Fort Madison	85	Berris Landing	108	Fort Sinquefield
16	Fakit Chipunta	37	Landrums Fort	60	Hickory Hall	86	Alexander Landing	109	Currys Fort
16	Turkey Town	38	Good Springs	61	Brewers Store	87	Johnsons Landing	110	Glass Redoubt
17	Thortons Lower Landing	39	Pugh	62	Campbells Mill	88	Mathewson Sawmill	111	Fort Guilett
18	Thompson Landing	40	Fort White	63	Gasport PO	89	Mathewson Landing	112	McGrews Fort
19	Murrells Landing	40	Macon	64	Cedar Creek Landing	89	Upper Madison Landing	113	Fort Easley
20	Coxes Woodyard Landing	40	Magoffins Store	65	Lees Store	90	Moores Landing	114	Fort Lavier
20	Nichols Landing	40	Smithville	66	East Bassetts Landing	90	Tate Landing	115	Hals Lake
21	Mitcham	41	Union	67	Moures Landing	91	East Maher Landing	116	Cane Creek
22	Sand Flat	42	Horeb	67	Wings Lower Landing	92	Betts Lower Landing	116	McDuffys Gin
23	Talcott PO	43	Asbury	68	Harwells Landing	93	Harry Davis Landing	117	Emmons Gin
23	Alameda	44	Pouncey	69	Phil Mays Landing	94	Dead Level PO	118	Shady Grove
24	Behrman	45	Cobbville	70	Milers Gin Landing	95	Fort Curney	119	New Prospect
24	Wades Station	45	Lyford	71	Masons Landing	95	Carney Landing	120	Eustis PO

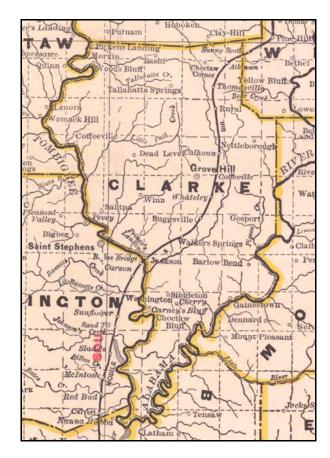
120	Pleasant Hill	131	Gosport Landing	141	Jackson Station	151	Cedar Creek Plantation	162	Nunnelee
121	Union Chapel	132	Bethel	142	Jackson Landing	151	Forbes Plantation	163	Oven Bluff
122	Rock Springs	133	Osage Woodyard Landing	143	Christmas Landing	152	Mathews	164	Weeks Pond
122	Cades Landing	134	Sellers Landing	144	Baileys Landing	153	Amity	165	Vickers
123	Forestdale	135	Flynn Gin Landing	145	St. Paul	154	Carney Bluff	166	Clarkes Store
124	McIver PO	136	Dickenson Station	146	Campbell Landing	155	Davis Bluff PO	167	Bedsoles Store
125	Scruggs Landing	136	Gayle	147	Shultys Landing	156	Rice PO	168	White Fort
126	Dallas Landing	136	Marianna	148	Cunninghams Woodyard Lndg.	157	Rosenburg PO	169	Shields Ferry
127	H.G. Davis Landing	137	Murphy	149	Cowans Gin	158	St. David PO	170	James Landing
128	Joe Davis Landing	138	Good Hope	150	Mitchells Woodyard Lndg.	159	Wilderness	171	Thomasville AF Station
129	Lower Madison Landing	139	Jackson Springs	151	Gilmore Plantation	160	Motts PO	172	Fort Glass
130	Roang Landing	140	Stave Creek	151	Castle Plantation	161	Mechanics Grove		

U.S. Census of Population by Decade

Towns	2000	1990	1980	1970	1960	1950	1940	1930	1920	1910	1900	1890	1880	1870
Coffeeville	360	431	448	441	250	211	250							280
Fulton	308	384	606	628	688	696	707	766	709	518	140			
Grove Hill	1,438	1,551	1,912	1,825	1,834	1,443	730	491				225	176	200
Jackson	5,419	5,819	6,073	5,957	4,959	3,072	2,039	1,828	1,331	1,379	1,039			
Thomasville	4,649	4,301	4,387	3,769	3,182	2,425	2,000	1,504	1,002	1,181	686	291		
Whatley										187				







Hudgins & Company, 1882